
Nebraska's Berggren Plan Habitat Accomplishments





DEDICATION



This plan is dedicated to the memory of Commissioner Lynn Berggren (1950-2016), whose passion, energy and enthusiasm for pheasants and pheasant hunting inspired all who helped create it.



Nebraska's Berggren Plan

Produce the best pheasant hunting experiences for the most people over the next five years.

Driving Factors

1) Increase p

THE BERGGREN PLAN

NEBRASKA'S MEGA PLAN IMPROVING PHEASANT HUNTING "We're all in!"

- 2) Increase h
- 3) Increase th

4) Manage hi



ling pheasants

asant hunters

opriately



Nebraska's Berggren Plan

Produce the best pheasant hunting experiences for the most people over the next five years.

Guiding Principles

Consider all manageable aspects of the pheasant hunting experience, with habitat and access (particularly for youth) as cornerstone activities

Concentrate work where it will be most effective (i.e., where habitat, hunter access, and community support come together) based on sound science

Set realistic management targets and expectations, and use financial and human resources as efficiently as possible to meet them

Foster strong partnerships with other public entities, private conservation organizations, and local communities in reaching shared goals

Elements of Nebraska's Berggren Plan

Funding and Policy Environment

Manageable Factors Affecting Pheasant Abundance

- **✓ NGPC Private Lands Programs**
- **✓ Partnership Assistance with USDA and NGO Conservation Program Delivery**
- ✓ Acquisition and Management of NGPC Public Lands
- ✓ Pheasant Releases, Population Genetics
- ✓ Statutes and Regulations Affecting Hunting and Predator Populations
- ✓ Experiences and Education Influencing Landowner Values

Manageable Factors Affecting Hunter Access to Land

- ✓ Public and NGO Lands Open to Hunting
- ✓ Open Fields and Waters (OFW) Program Increasing Hunter Access to Private Lands
- ✓ Statutes and Regulations Affecting Controlled Shooting Areas (CSAs)

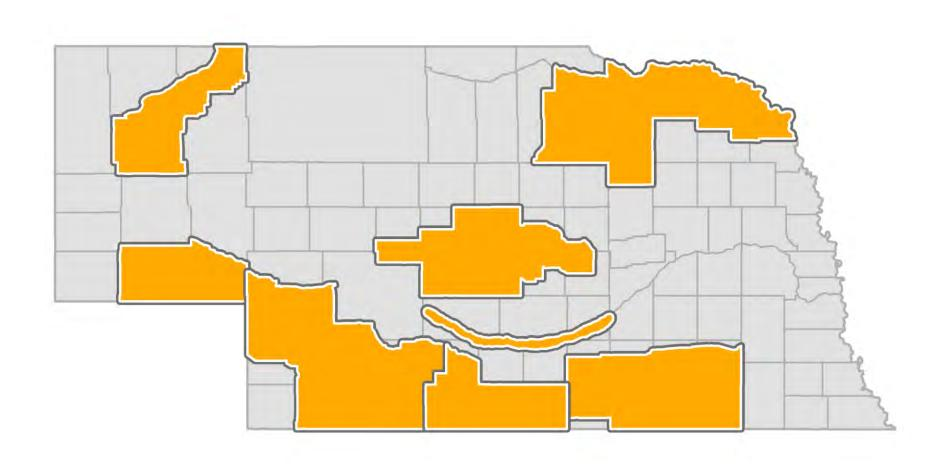
Manageable Factors Affecting Potential Pheasant Hunter Numbers

- √ RDR Programs and Partnerships
- ✓ Statutes and Regulations

Manageable Factors Affecting Hunter Expectations

✓ NGPC Hunting Forecasts, Media, Marketing and Advertising.

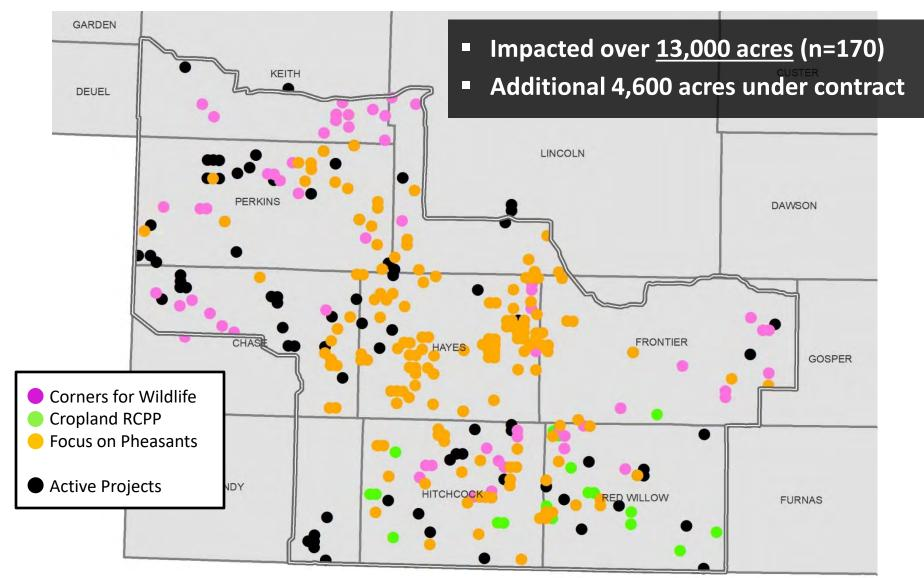
Nebraska Pheasant Habitat Suitability Model and Berggren Plan Priority Areas



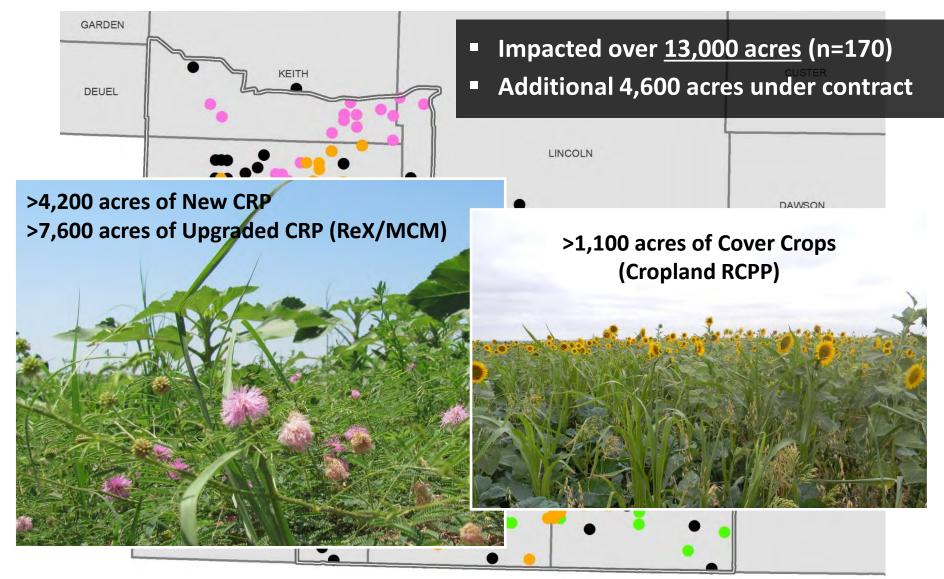
- Corners for Wildlife (CFW) PF partnership program targeting upland habitat establishment on pivot corners
- **Cropland RCPP** Incentivizes use of wildlife-friendly cover crops in existing crop rotations
- CRP TA Technical assistance provided by NGPC Partners staff towards CRP delivery
- Focus on Pheasants (FOP) NGPC's umbrella program for upland habitat establishment and management
- Grassland Improvement Program (GIP) PF partnership program incentivizing rangeland deferment/Rx burning
- Grassland Bird RCPP Incentivizes grassland management activities to benefit quail and prairie grouse
- Habitat Share PF partnership program used to increase capacity in managing NGPC Wildlife Management Areas (WMAs)
- Legacy/PR Project Grant-funded, grassland/woodland restoration projects focused in Biologically Unique Landscapes (BULs)
- NET Stubble Incentivized leaving tall wheat and milo stubble for associated Ag/wildlife benefits (expired in 2017)
- Next Gen PF partnership program that incentivizes the establishment of pollinator habitat
- **Rx Burn Trailer** PF partnership program providing mobile burn units for use by private landowners/burn associations
- Wetland Incentives Program (WIP) NGPC's umbrella program for wetland restoration and management



Southwest FOP 2018 Habitat Accomplishments



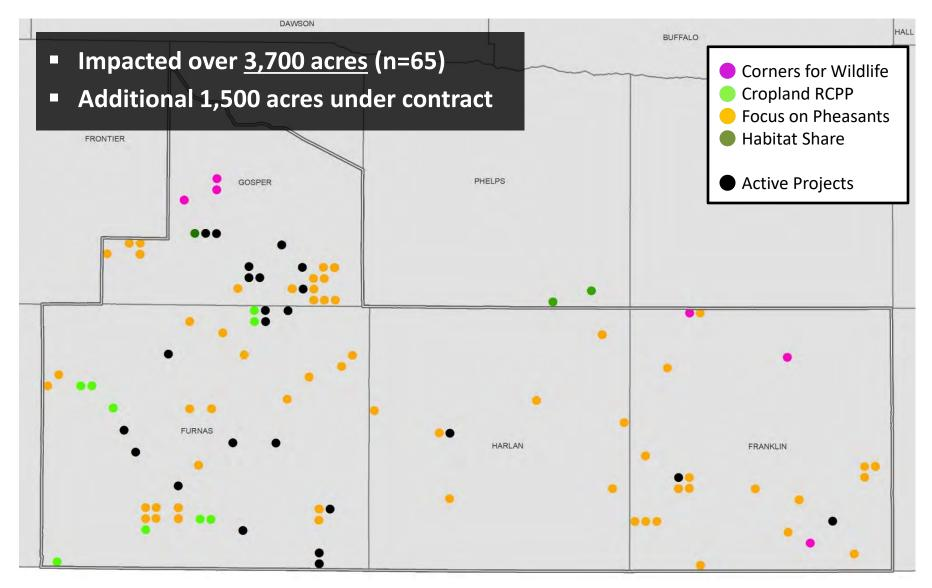
Southwest FOP 2018 Habitat Accomplishments



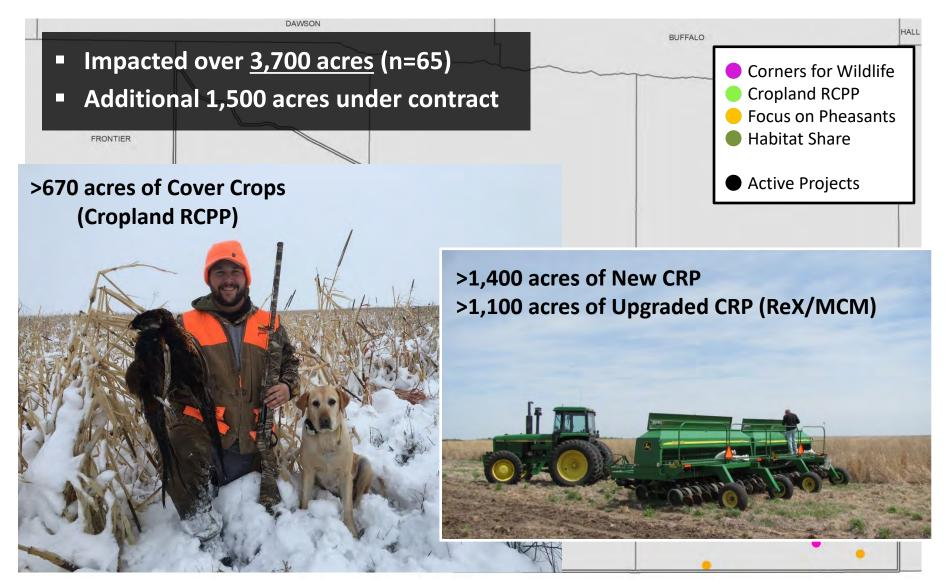
South-Central Focus on Pheasants (FOP) Area



South-Central FOP 2018 Habitat Accomplishments



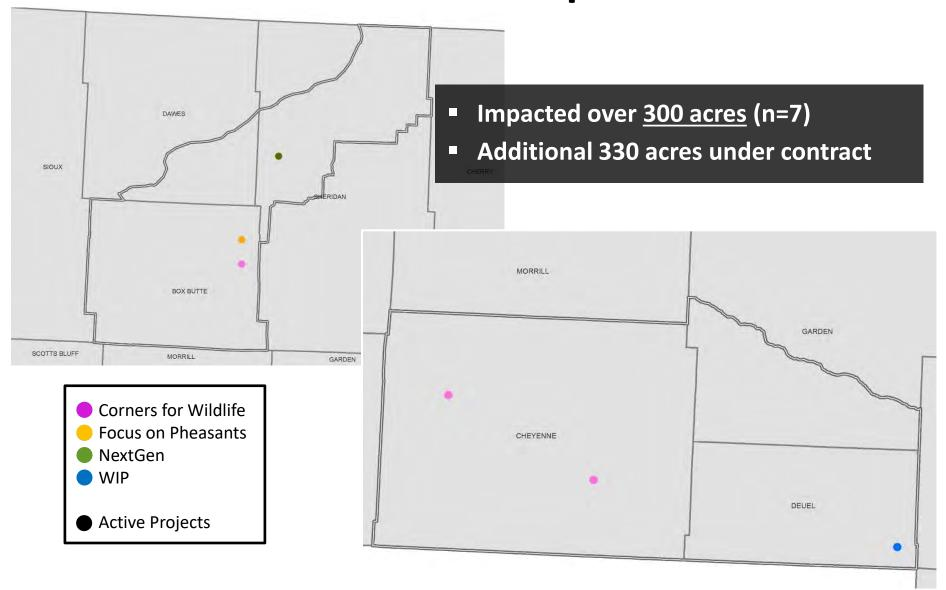
South-Central FOP 2018 Habitat Accomplishments



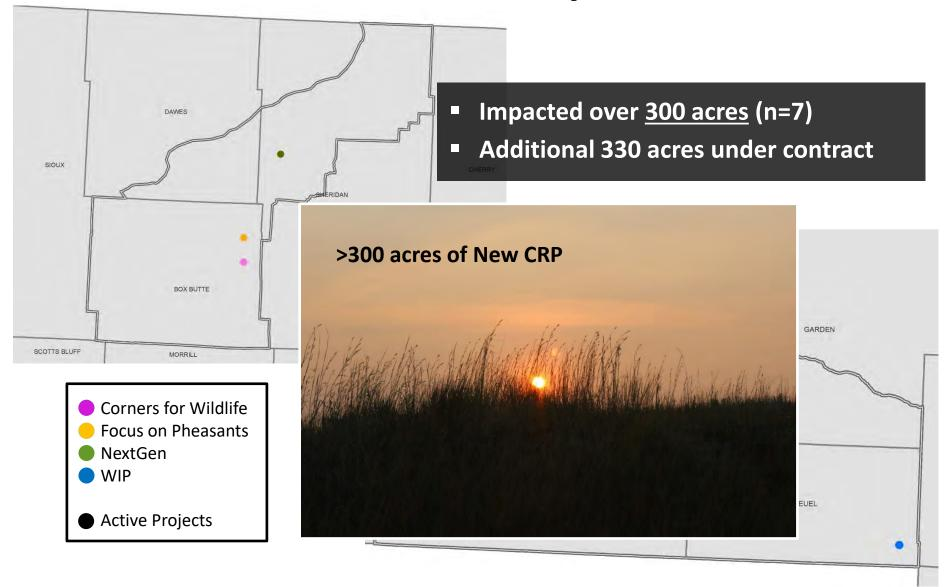
Northern and Southern Panhandle Pheasant Opportunity Areas



Northern and Southern Panhandle POAs 2018 Habitat Accomplishments

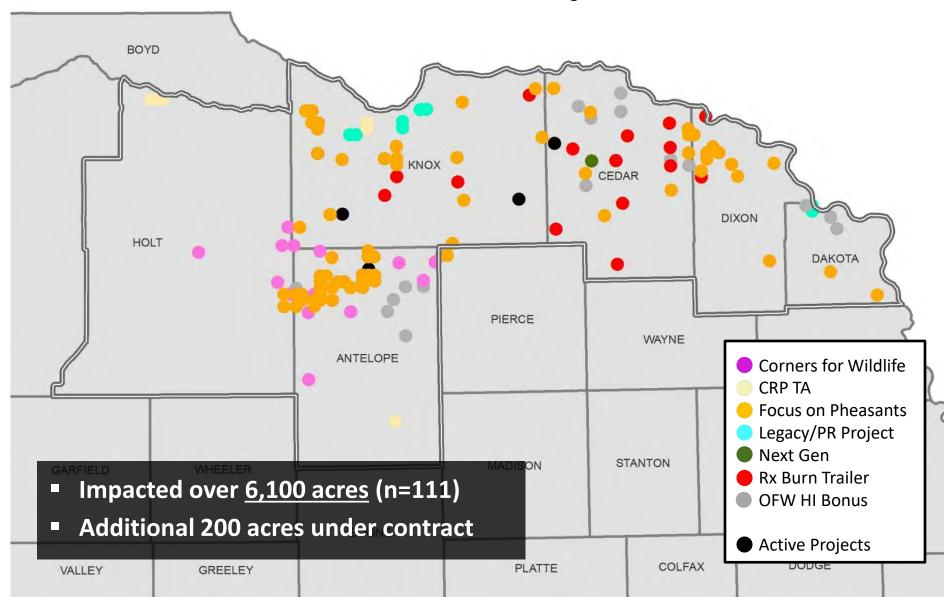


Northern and Southern Panhandle POAs 2018 Habitat Accomplishments




Northeast Pheasant Opportunity Area

Northeast POA 2018 Habitat Accomplishments

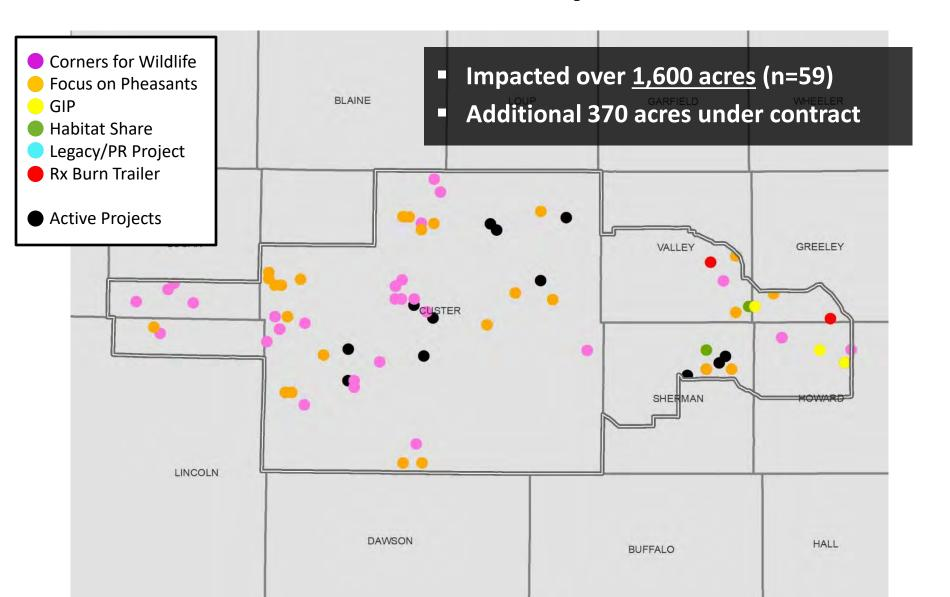


Northeast POA 2018 Habitat Accomplishments

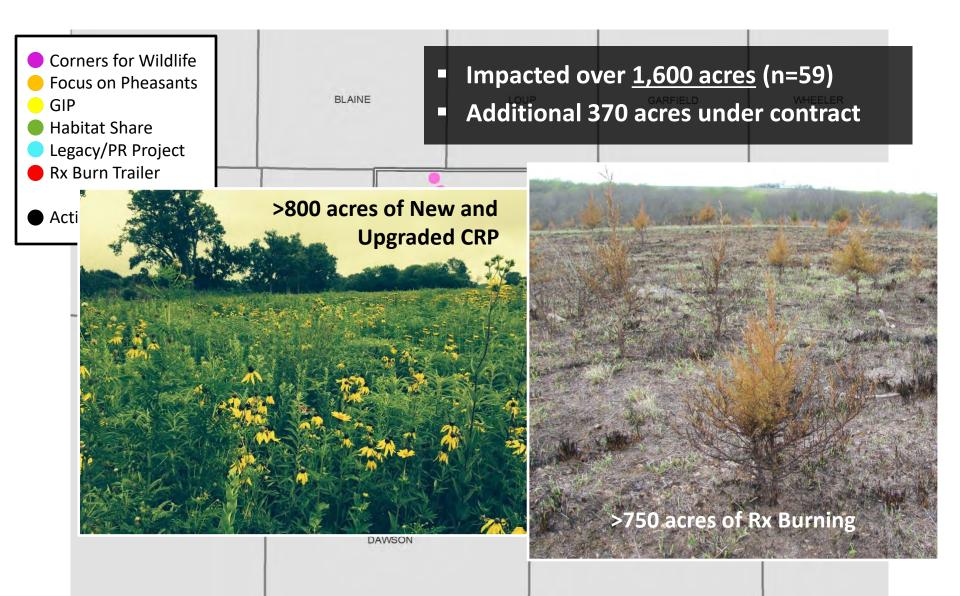




Central POA 2018 Habitat Accomplishments

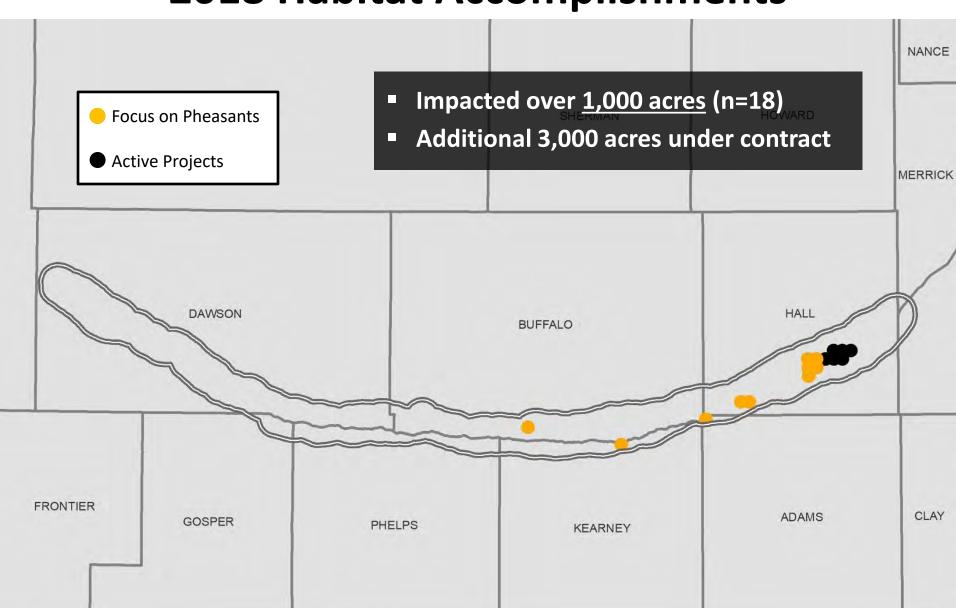


Central POA 2018 Habitat Accomplishments

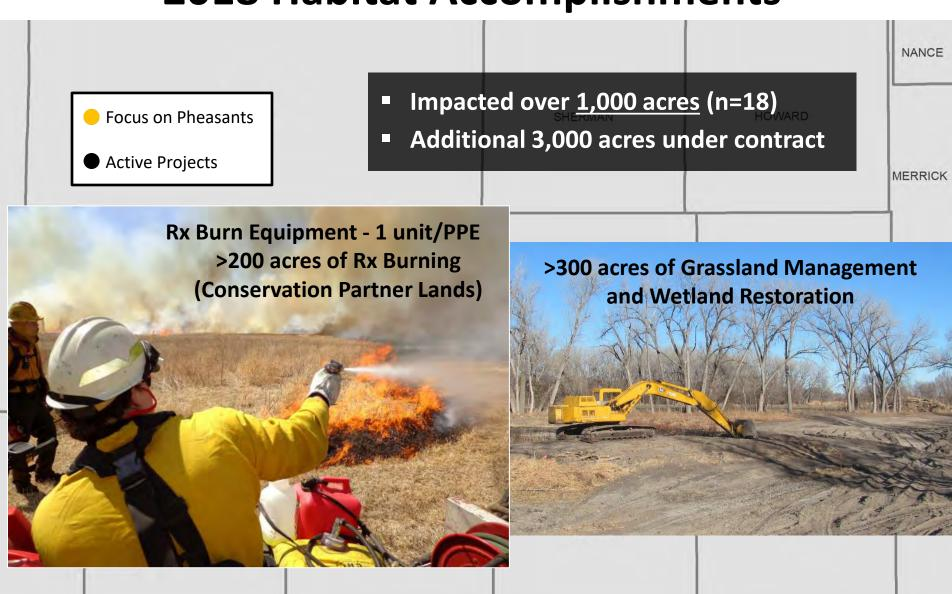




Central Platte POA 2018 Habitat Accomplishments

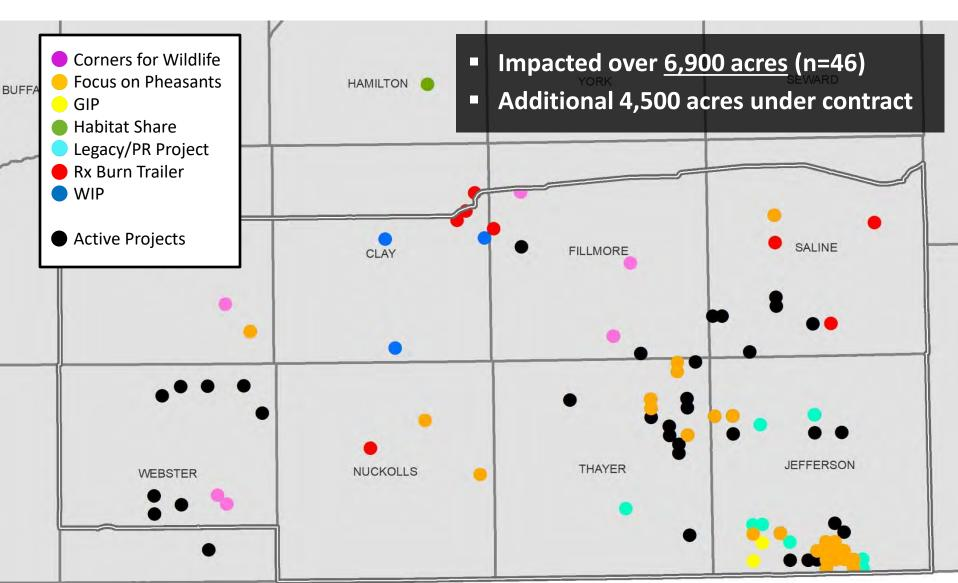


Central Platte POA 2018 Habitat Accomplishments

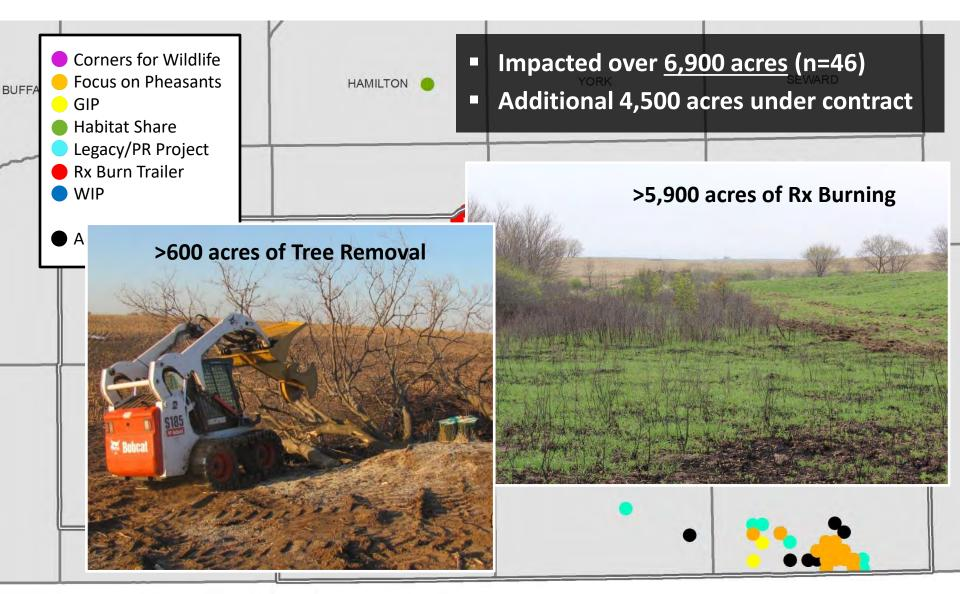




Southeast POA 2018 Habitat Accomplishments



Southeast POA 2018 Habitat Accomplishments



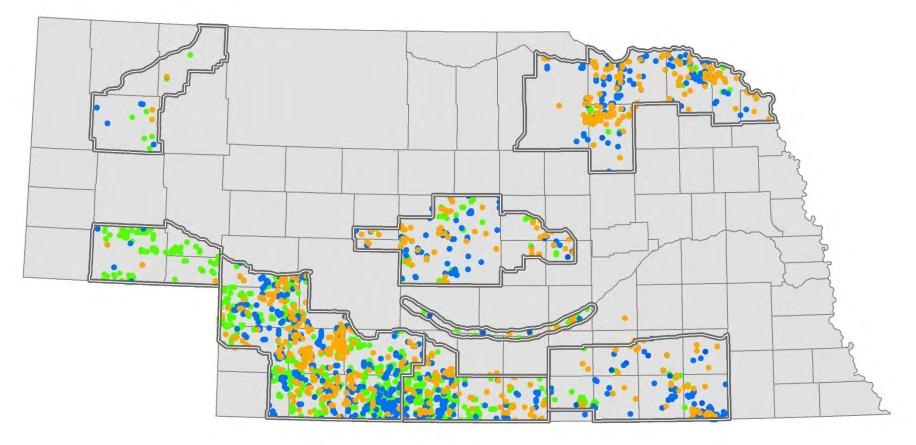
Berggren Plan Habitat Accomplishments

- CY 2016 (72,935.6 acres)
- **CY 2017 (52,104.6 acres)**
- CY 2018 (33,050.4 acres)

Years #1-3:

>158,000 Acres

(1,720 projects)




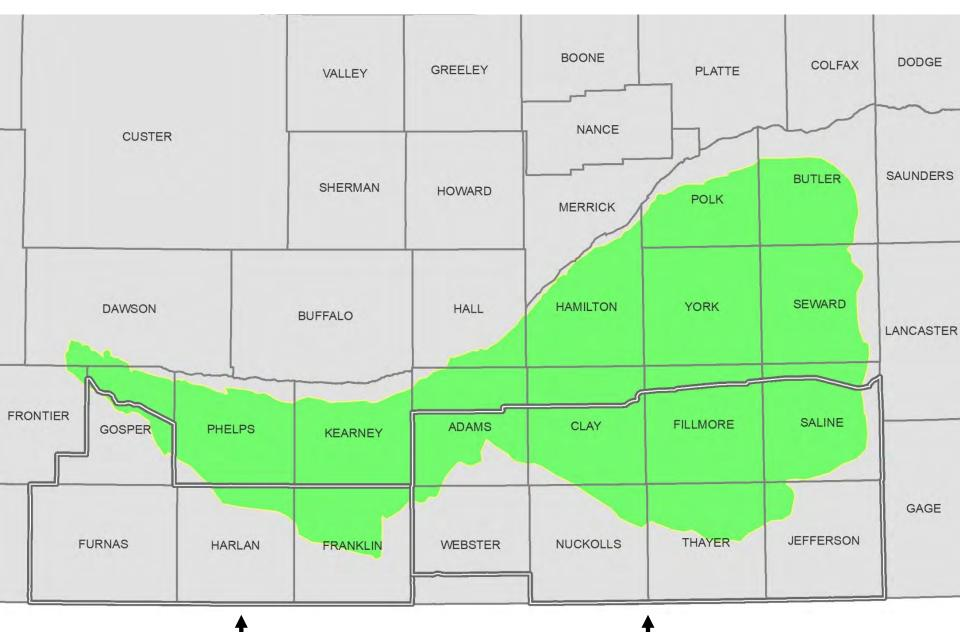












South-Central FOP Area

Southeast POA

Southeast Pheasant Opportunity Area (POA) Wetland Restoration/Management Incentives

Up to 100% of project costs

- Sediment removal
- Pit fills
- Tree Removal
- Grass Seeding
- Control of Invasive Vegetation (chemical, disking, etc.)









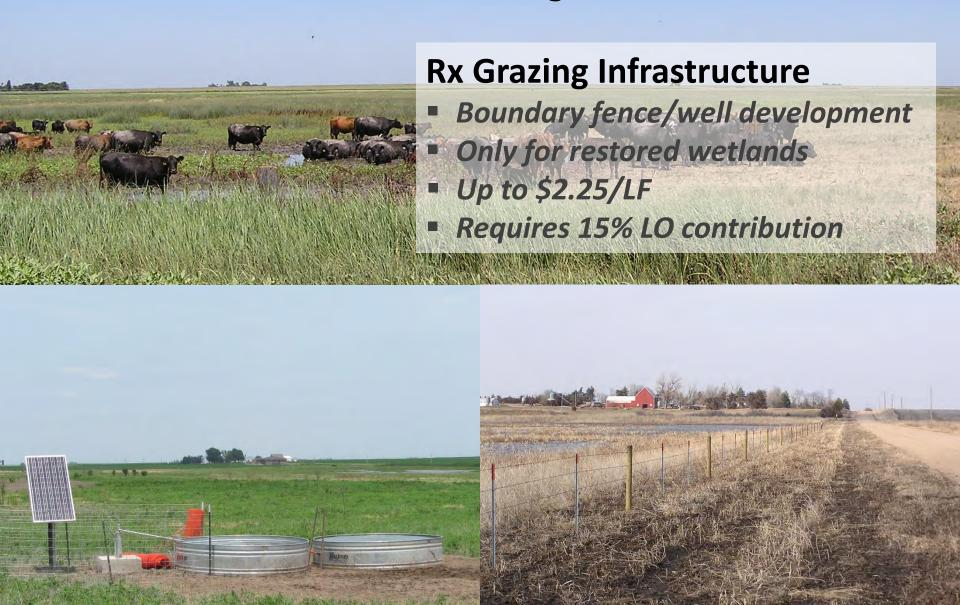
Southeast Pheasant Opportunity Area (POA) Wetland Restoration/Management Incentives



Pivot Crossing Systems - tires, tracks, VRI

- Only for restored wetlands
- Requires 15% landowner contribution

Southeast Pheasant Opportunity Area (POA) Wetland Restoration/Management Incentives



Southeast Pheasant Opportunity Area (POA) Grassland Restoration/Management Incentives

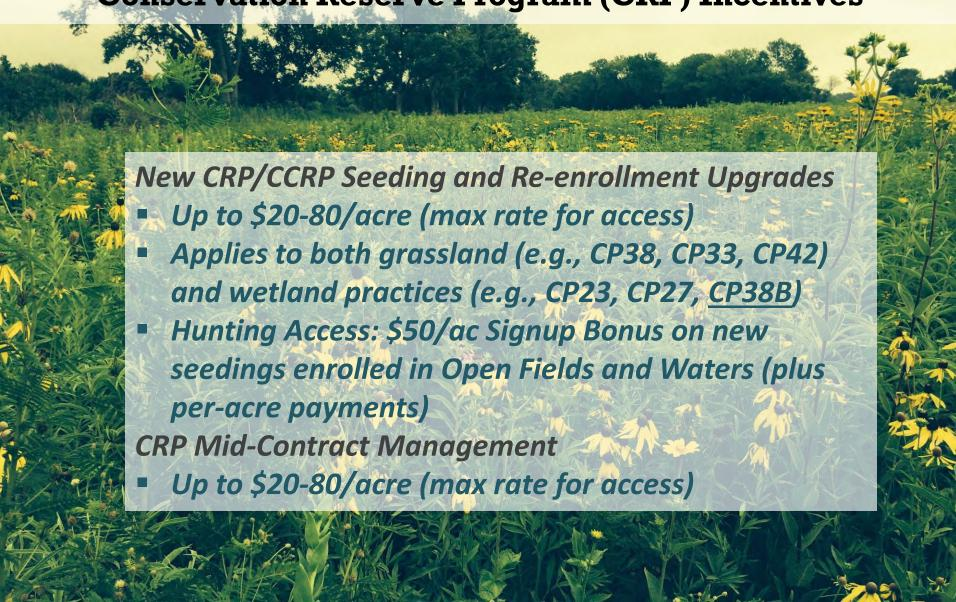
Prescribed Fire

- \$10/ac not to exceed 160 acres
 Invasive Tree Removal
- Up to \$300/ac
- Requires 25% LO contribution and use of Rx fire
 Fire-Driven Grazing
- \$10/ac to burn 1/3 of pasture annually and \$15/ac to stock @ ~1AU/ac (up to 3 years)

Grazing Infrastructure

- Up to \$2.25/LF on fencing/well development to facilitate patch-burn or rest-rotation grazing systems
- Requires 25% landowner contribution
 Grassland Renovation (re-seeding)
- Up to \$125/ac not to exceed 160 acres







Migratory Bird State Acres For wildlife Enhancement (SAFE) Eligible Areas of Nebraska

(<u>CP38B</u>: 10K acres)

Joint Venture, Grand Island, NE

